Delta Monitoring Programs & Directory

Thomas Jabusch
Aquatic Science Center



### What we said>>>>



- o Build on existing efforts
- o Identify efficiencies
- o Data gaps?

## **Products**

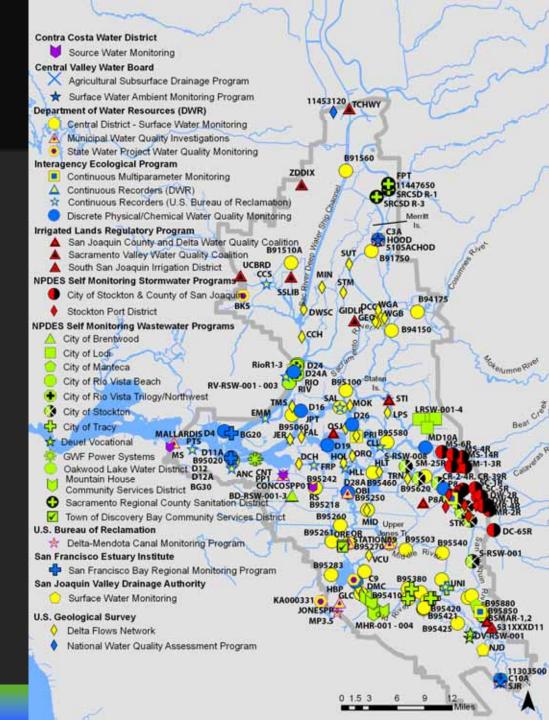







# Water Quality Monitoring in the Delta

Overview of Delta Monitoring Sites by Program







Receiving Water Continuous Regional/Watershed Water Supply

# "Box" 1: continuous

**Continuous Multiparameter** 

IEP EMP

**Continuous Recorders** 

#

**DWR** 

A Rec

Reclamation

**Delta Flows Network** 



**USGS** 

**Delta-Mendota Canal** 



Reclamation

**MWQI** 



**DWR** 

**State Water Project** 

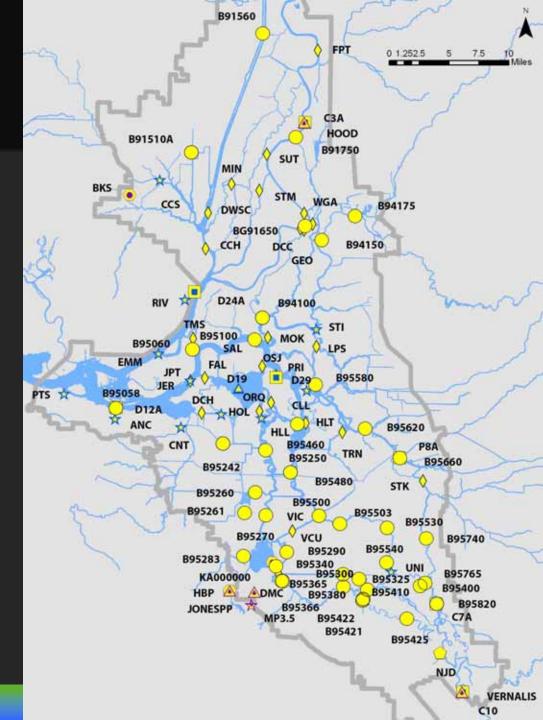


**DWR** 

**Surface Water Monitoring** 



DWR Central District DWR/SJVDA



# "Box" 2: receiving water

**Irrigated Lands** 

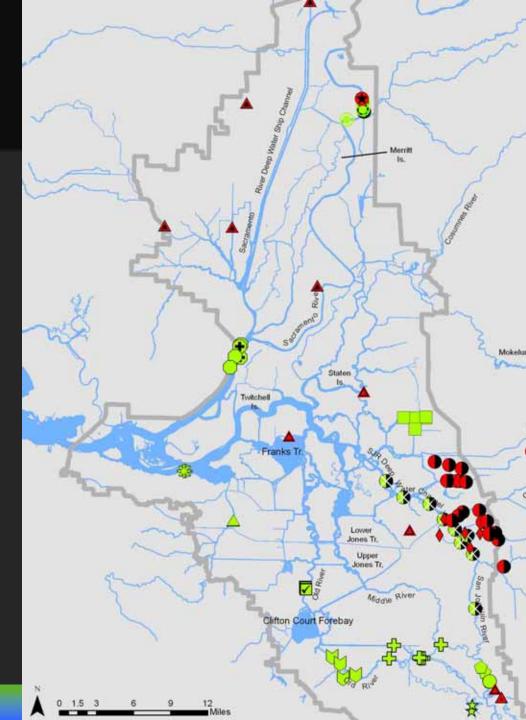


**NPDES Stormwater** 



**NPDES Wastewater** 

green



# "Box" 3: water supply

#### **Delta-Mendota Canal**



**State Water Project** 

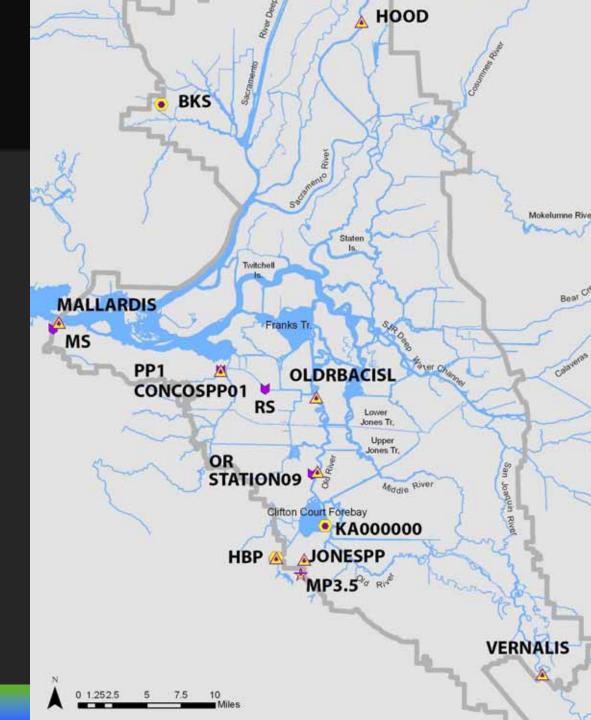


**MWQI** 



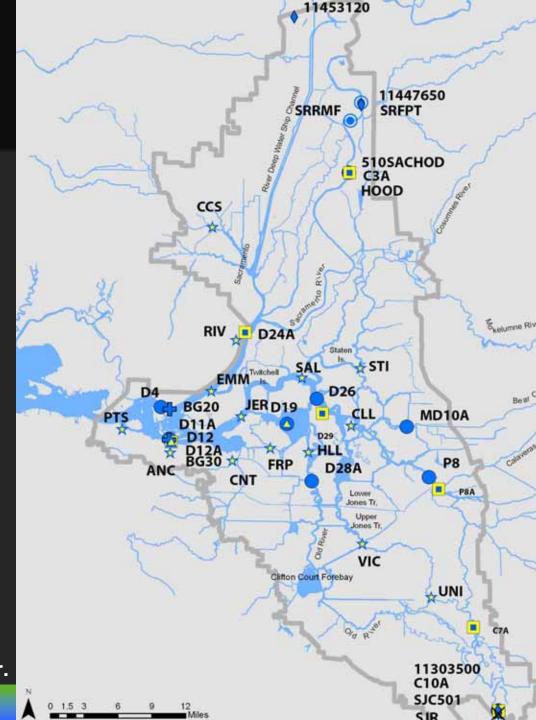
**Source Water Monitoring** 





# "Box" 4: regional/ watershed

- ↑ SWAMP
   □ Continuous Multiparameter (IEP EMP)
   # Continuous Recorders (DWR)
   ↑ Continuous Recorders (Reclamation)
- Discrete Physical/Chemical (IEP EMP)
- San Francisco Bay RMP
- Sacramento CMP
- X National Water Quality Assessment Pr.



#### San Francisco Bay Regional Monitoring Program

http://www.sfei.org/rmp/index.html

Agency/Organization

San Francisco Estuary Institute

**Project Contact** 

Meg Sedlak (510) 746-7345 meg@sfei.org Start Date

1993

End Date ongoing

**Monitoring Objectives** 

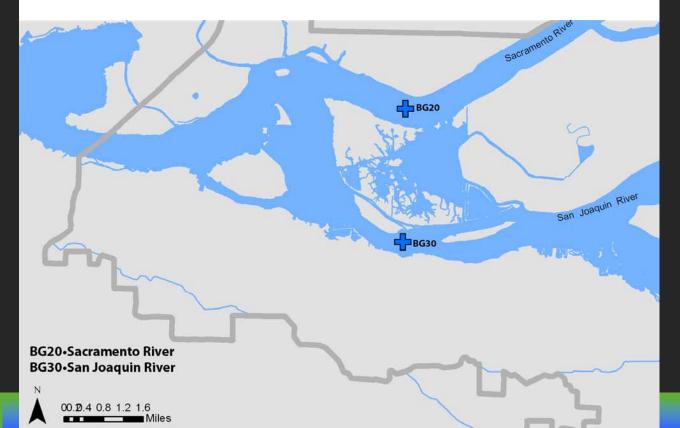
Collect data and communicate information about water quality in the San Francisco Estuary to support management decisions.

Annual Budget

\$3M(entire program)

Sampling Locations

Number of active sites (Delta only): 2



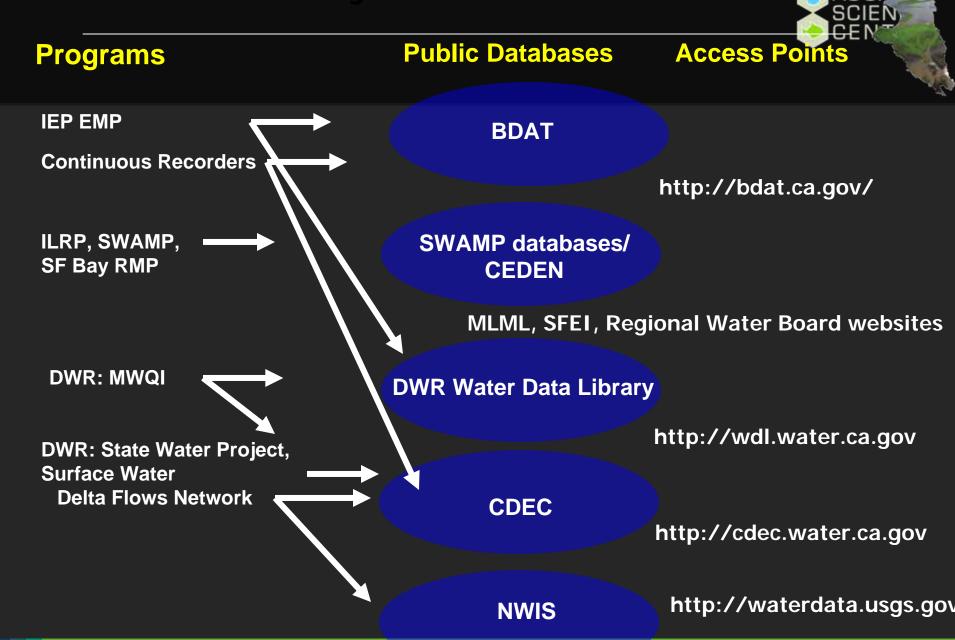


#### San Francisco Bay Regional Monitoring Program

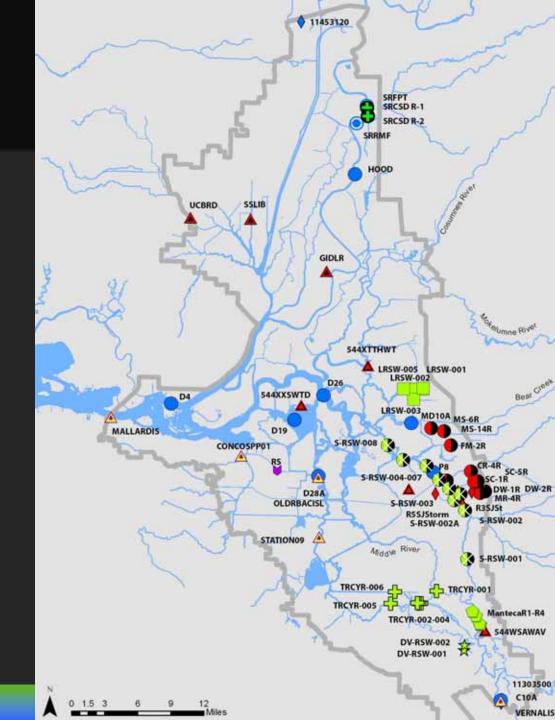
Parameters	Sample Type
Bioassessment: Chlorophyll a, Phaeophytin a	Community
bioassessilience Chiorophyli a, Phaeophydin a	Communicy
General Sediment Quality: Particle Size	Sediment Quality
<b>General Water Quality:</b> DO, EC, pH, Temperature, TSS	Water Quality
Hydrology: Depth	Water Quality
Major Ions and Minerals: Hardness, Silica	Water Quality
Trace Elements & Metals: Arsenic (Dissolved), Cadmium (Dissolved), Copper (Dissolved), Iron (Dissolved), Lead (Dissolved), Manganese (Dissolved), Cobalt (Dissolved), Nickel (Dissolved), Selenium (Dissolved), Silver (Dissolved), Zinc (Dissolved)	Water Quality
<b>Mercury:</b> Mercury (dissolved), Methylmercury (dissolved)	Water Quality
<b>Pesticides:</b> Herbicides, Organochlorine Pesticides, Organophosphates	Water Quality
Sediment Chemistry: Aluminum (Total), Ammonium as N, DOC, Mercury (dissolved), Methylmercury (dissolved), Nitrate as N, Nitrite as N, PAHs, PBDEs, PCBs, TOC, Phosphate as P, Total Nitrogen,	Sediment Qualit
<b>Tissue Chemistry:</b> Aluminum (Total), Mercury (dissolved), Methylmercury (dissolved)	Bioaccumulation
<b>Sediment Toxicity:</b> (Amphipod) % Survival; (Bivalve) % Normal Development	Toxicity
<b>Water Toxicity:</b> (Amphipod) % Survival; (Bivalve) % Normal Alive	Toxicity
Data Availability URL	



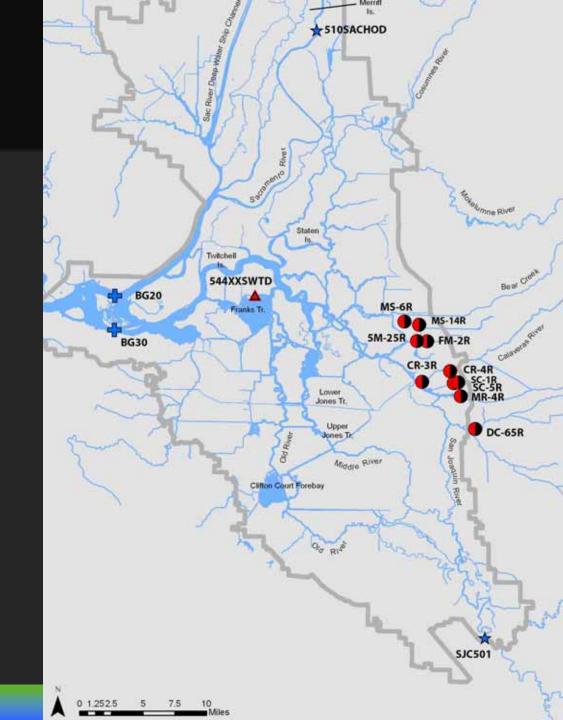
#### Data Availability:



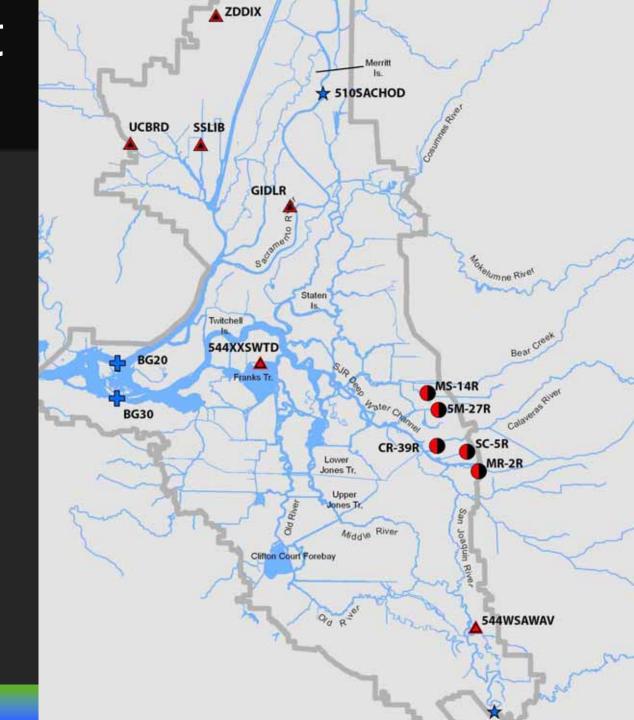
## **Ammonia**



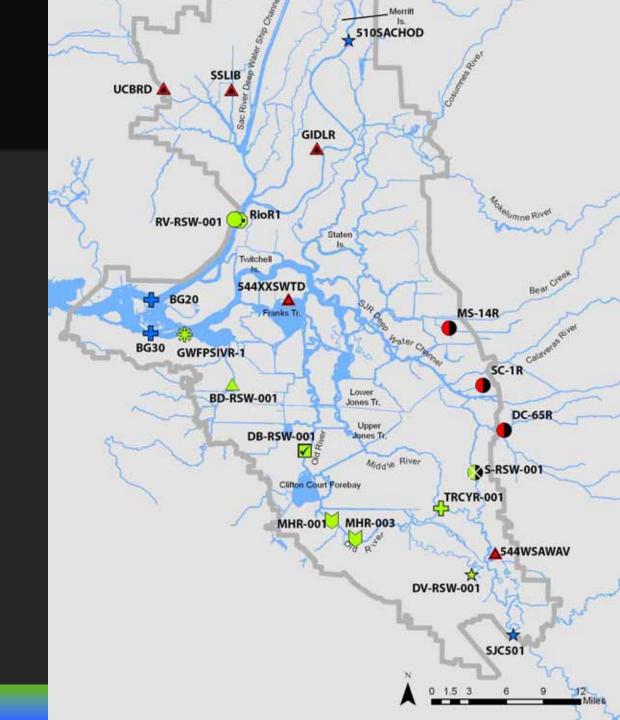
# Sediment Contaminants



# Sediment Toxicity



# Water Toxicity





If we took the funds currently being spent on monitoring and prioritized information needs on which to spend it, would monitoring look the same as it does today?

# Shared monitoring/assessment objectives or topics



- = > Patterns?
  - potential redundancies
  - gaps
  - opportunities for coordination

- = > exchange of requirements for participation?
  - reduce frequency, parameters, or stations?
  - periodic shifts?



## Speaking Points - On-line Directory

- What it is and how it could help
- How it works
- Status as of today
- Where to take it from here



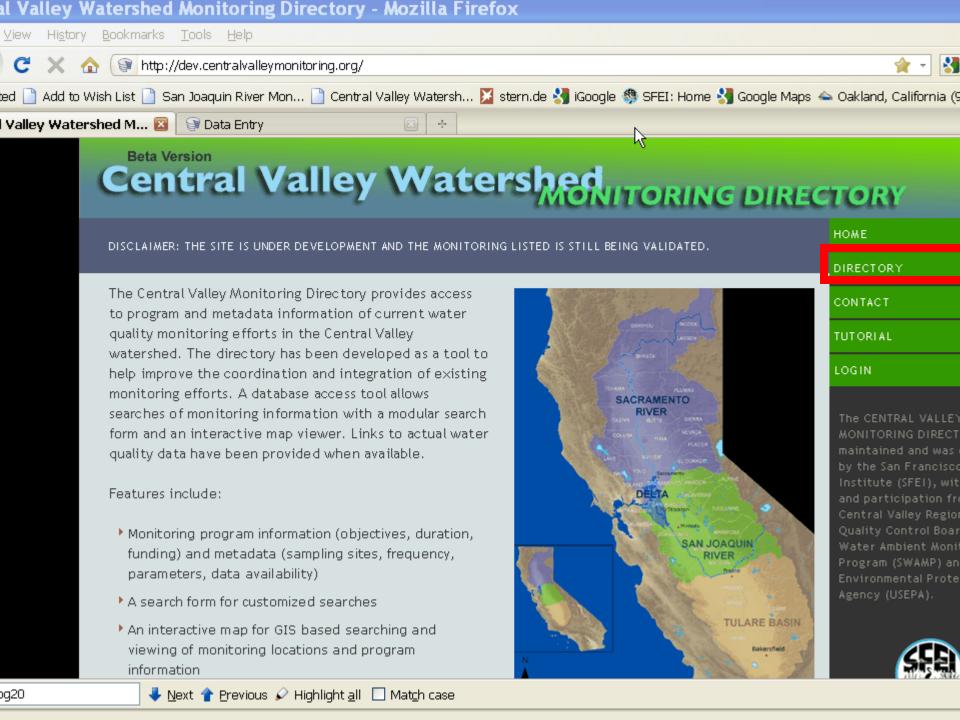
#### Purpose of the online-directory:

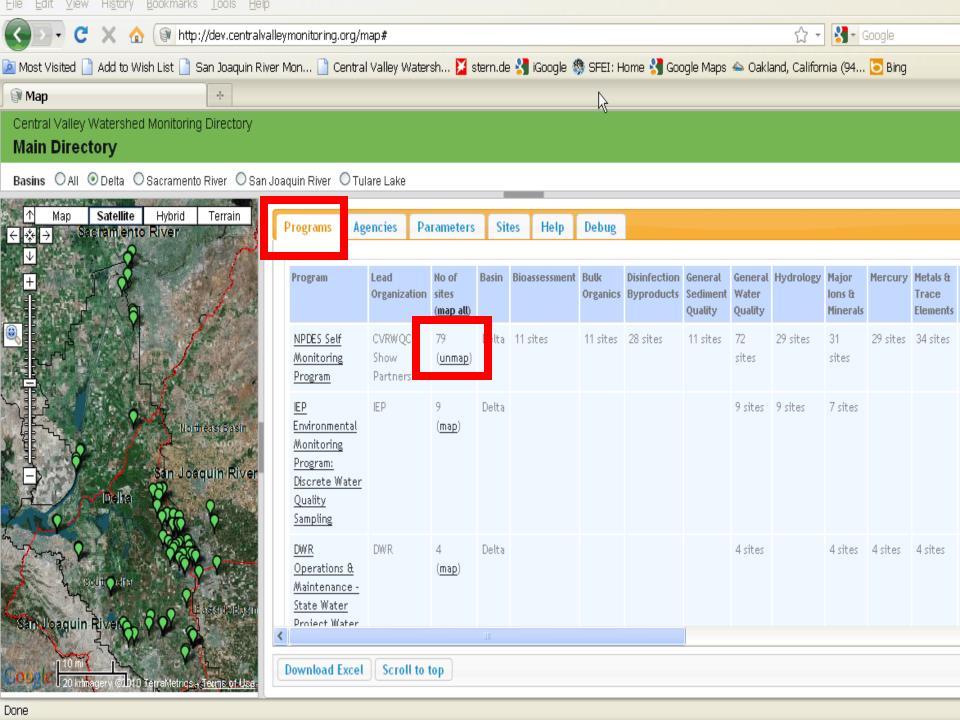
- Basic Information Needed to Improve Coordination
- Who else is sampling what when where?
- Where's the data/information available?
- Report goes out of -date
- Directory virtual monitoring "yellow pages"; can be updated and maintained

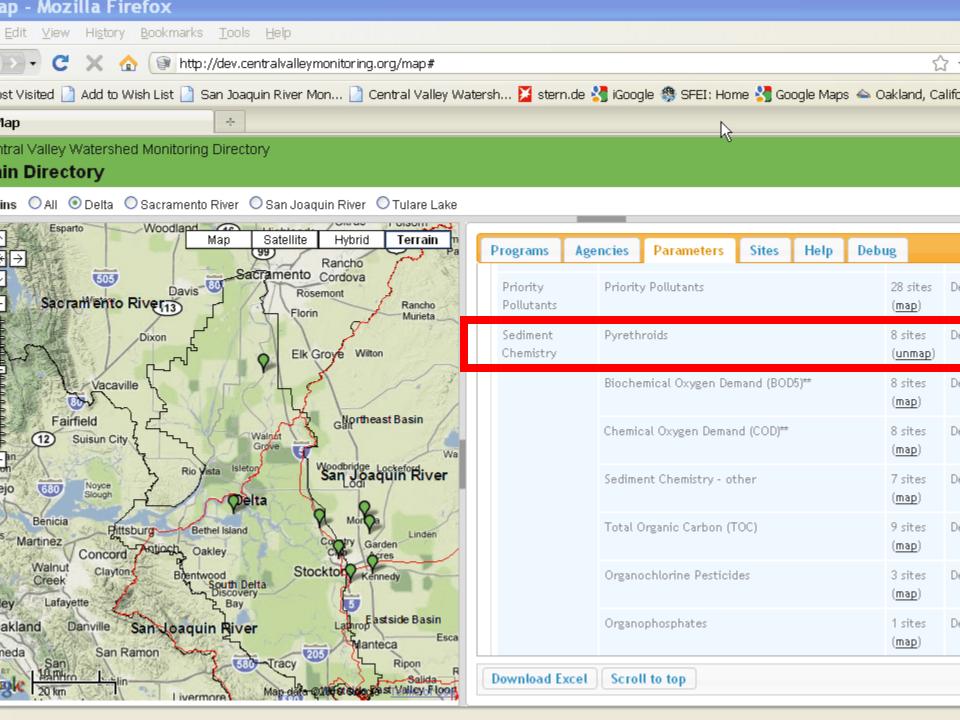


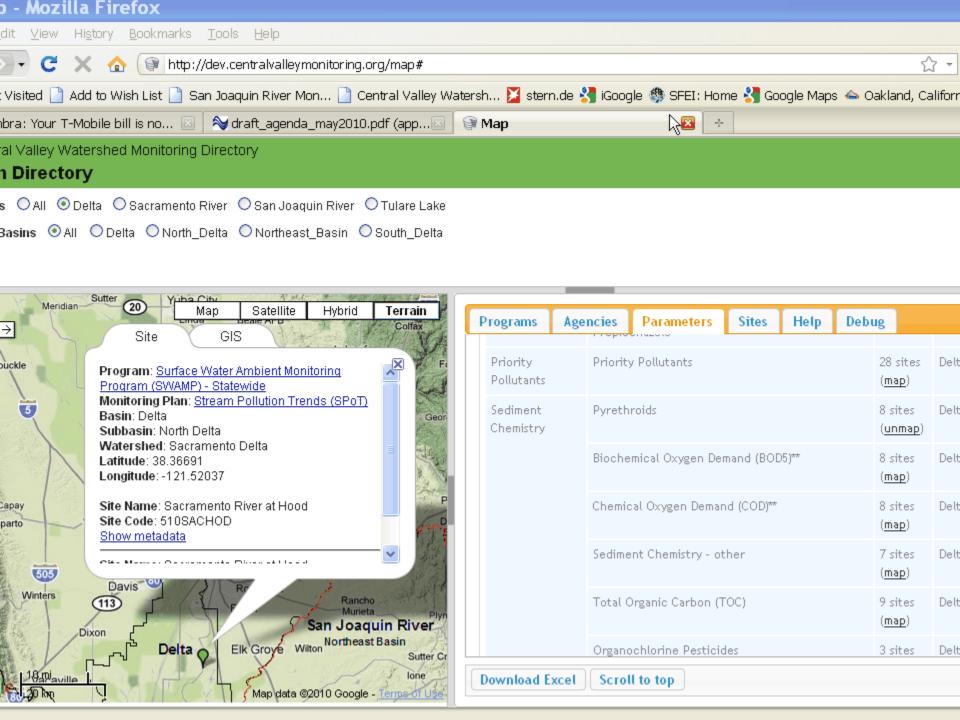
## Directory "Tour":

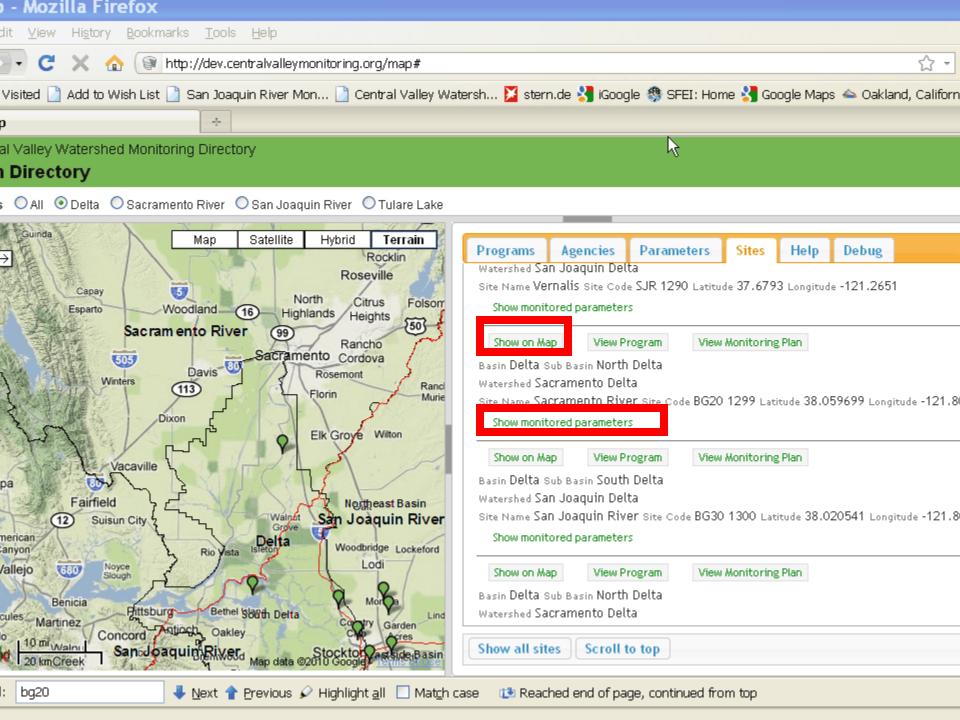
- Directory itself ("yellow pages")
- Populating updating

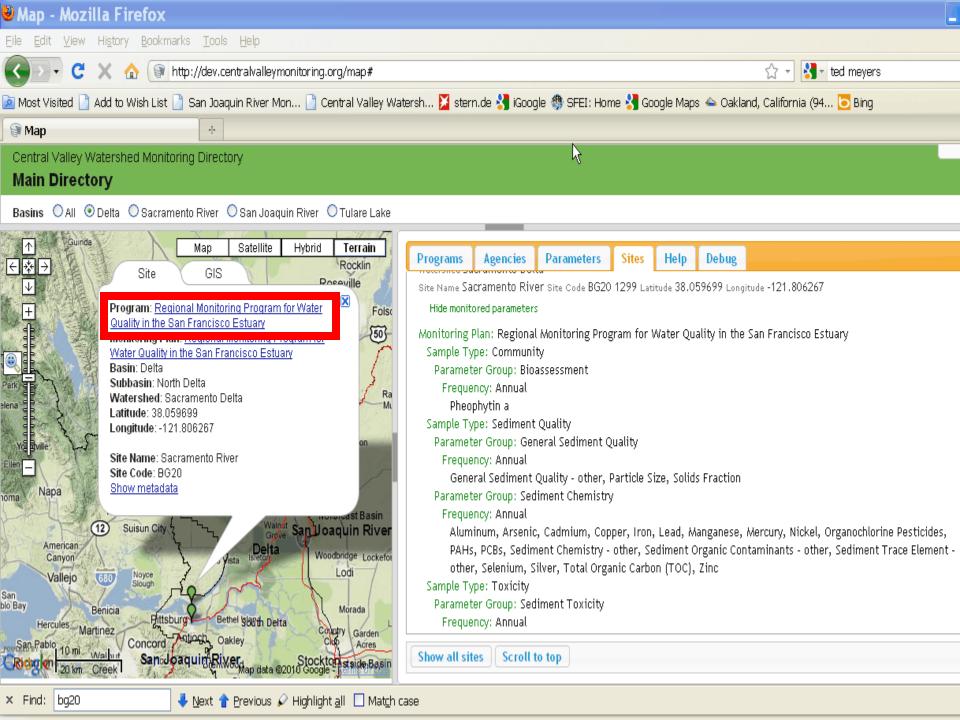


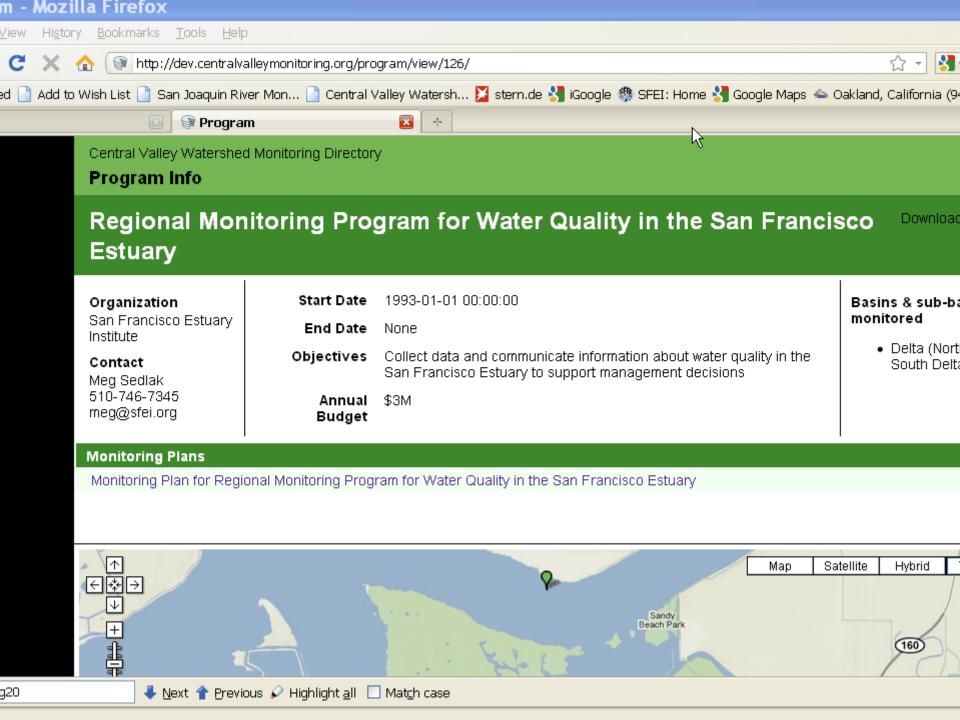




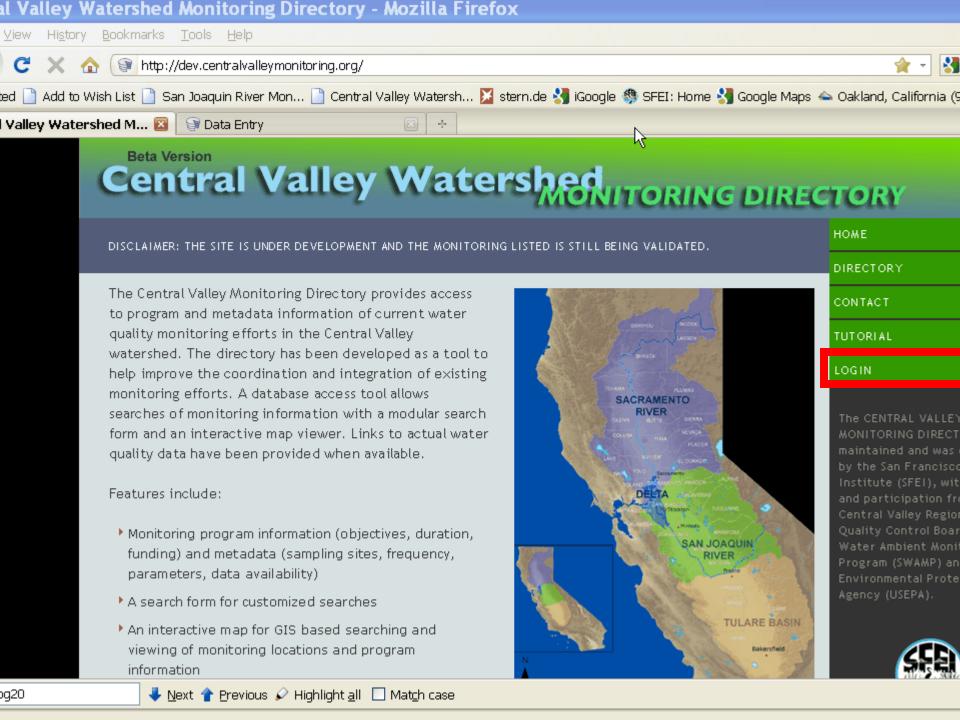




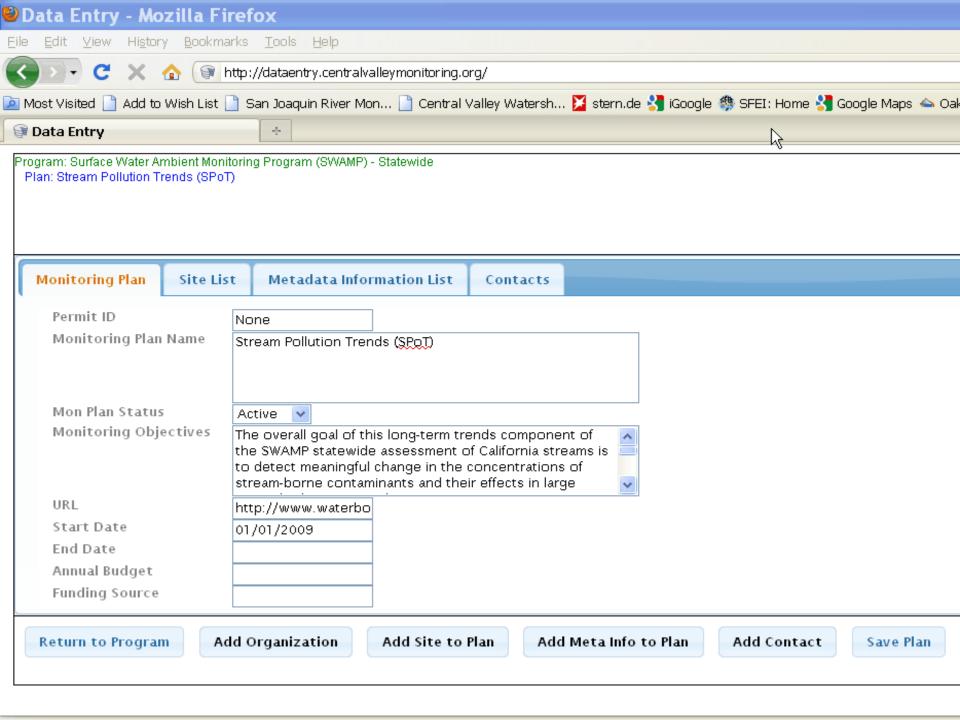




- Mozill	la Firefox				
v Hi <u>s</u> tory	<u>B</u> ookmarks <u>T</u> ools <u>F</u>	<u>f</u> elp			
X	🏠 📦 http://dev.centr	☆ → 🛂 → Google			
Add to V	Wish List 📄 San Joaquin	River Mon 🗋 Central V	'alley Watersh 🔀 stern.de 🛂 iGoogle 🥞 SFEI: Ho	ıme 🛂 Google Maps 📤 Oa	akland, California (94 迃 Bing
		jram	*		
	Contaminants		NE		
	Nutrients	Chlorophyll a , Phospha	ate as P PO4-P, Total Ammonia as Nitrogen NH3-	N	Annual
	Organic Carbon (OC)	Dissolved Organic Cart	oon (DOC)		Annual
	Organic Contaminants	PAHs, PCBs			Annual
	Pesticides	Organochlorine Pesticio	des, Organophosphates, Pesticides - other		Annual
	Sediment Chemistry	PAHs, PCBs, Sediment	dmium, Copper, Iron, Lead, Manganese, Mercury, Chemistry - other, Sediment Organic Contaminar r, Total Organic Carbon (TOC), Zinc		
	Sediment Toxicity	Bivalve (% normal deve	elopment)		Annual
	Water Toxicity	Amphipod (% survival)			Annual
	✓ ► Showing 1 t	o 14 of 14 entries		Searci	n:
	Data Products	Available Online 🕏	URL	Available by Requ	est∳ Comment ∳
	Annual Report	Yes	http://www.sfei.org/rmp/rmp_docs.html	Yes	
	Downloadable data	Yes	http://www.sfei.org/rmp/rmp_data_access.html	Yes	
	Newsletter	Yes	http://www.sfei.org/rmp/rmp_news.htm	Yes	
	Other	Yes	http://www.sfei.org/sfeireports.htm#RMP	Yes	Program reports
	Synthesis Report	Yes	http://www.sfei.org/sfeireports.htm#RMP	Yes	
	✓ ► Showing 1 t	o 5 of 5 entries		Searci	n:









#### Next:

- Public release
- Consult with regional monitoring groups
- Feasibility study